There's a Sand Layer in my Peat! Back Barrier Salt Marshes as a Geological Archive of Storm Activity



Rachel Stearns

Rachel Carson National Wildlife Refuge





The Beaches Conference Friday, June 15, 2019











- Study Area Ogunquit River Estuary in Wells, ME
- Do remnant agricultural embankments have a sedimentary signature?




- Study Area Ogunquit River Estuary in Wells, ME
- Do remnant agricultural embankments have a sedimentary signature?
- Possibly!



Storm Deposits

- Core 101 North of Moody Embankment
- 5 sand layers





Storm Deposits

- Core 102 South of Moody embankment
- 16 sand layers

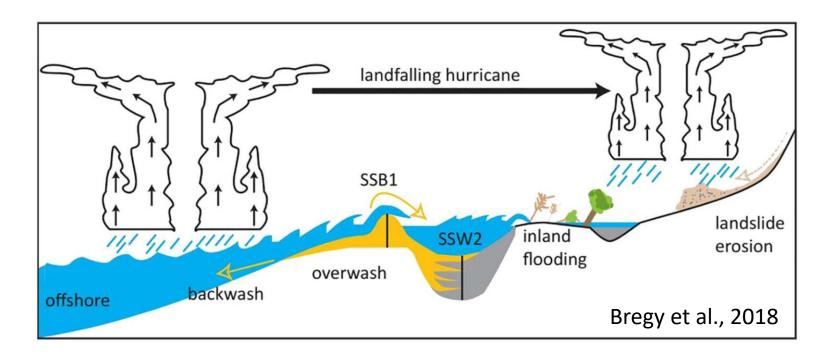




Paleotempestology

- The study of past storm activity through geological proxies
- Why is this important?
 - Increased intensity/frequency of extreme storm events and relative sea-level rise trends



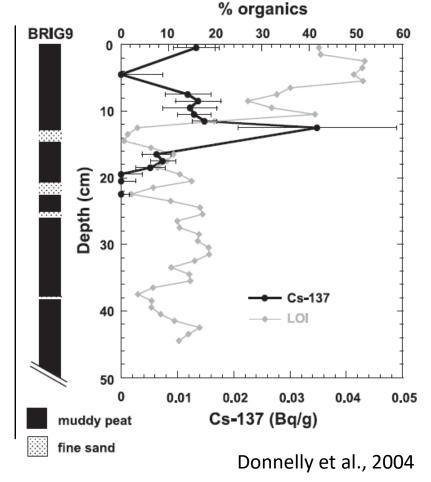


Paleotempestology

- The study of past storm activity through geological proxies
- Why is this important?
 - Increased intensity/frequency of extreme storm events and relative sea-level rise trends
- What do we gain?
 - An extended record of intense storms
 - Assessment of hurricane/nor'easter risks and recurrence intervals
 - A better understanding of drivers of intense storm variability

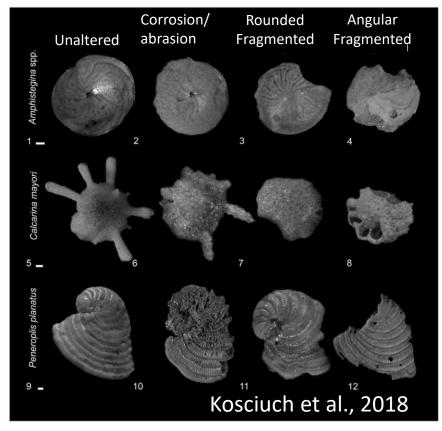
Modern Analogues

- Sediment grain size sediment transport and deposition
- Sediment organic content
- Microfossil species and condition (Kosciuch et al., 2018)
 - Sediment origin and distance of transport



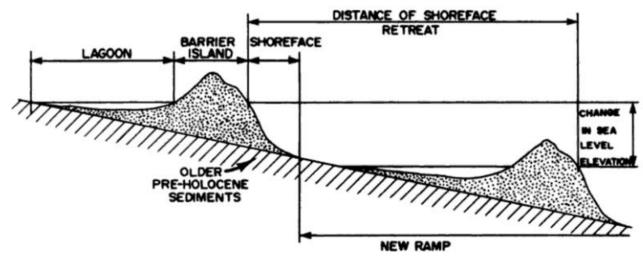
Modern Analogues

- Sediment grain size sediment transport and deposition
- Sediment organic content
- Microfossil species and condition (Kosciuch et al., 2018)
 - Sediment origin and distance of transport



Complications and Limitations

- Barrier height changes
- Changes in sensitivity to inundation
 - RSL rise
 - Changing coastline position
 - Coastline development



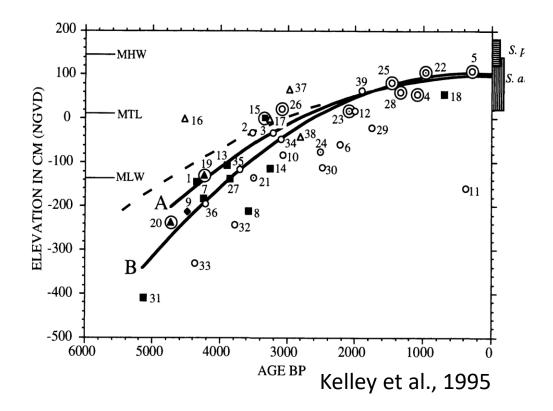
Complications and Limitations

- Barrier height changes
- Changes in sensitivity to inundation
 - RSL rise
 - Changing coastline position
 - Coastline development
- Preservation potential of deposits
 - Post-event and repeat surveys



Complications and Limitations

- Barrier height changes
- Changes in sensitivity to inundation
 - RSL rise
 - Changing coastline position
 - Coastline development
- Preservation potential of deposits
 - Post-event and repeat surveys
- Records are limited to depth of salt marsh peat sequences



Concluding Remarks

- A wealth of unused geological evidence is preserved in New England marshes with salt marsh peat sequences that span the last ~4,000 years in southern Maine (Kelley et al., 1995).
- These deposits can help New England coastal communities better prepare for future changes in storm activity
- Current research site in Falmouth, MA (Castagno et al., 2017)
- Past research sites in southern Rhode Island (Donnelly et al., 2001; Ford, 2003) and Saco, Maine (Buynevich et al., 2004).

Thank You!



References

- Bregy, J. C., Wallace, D. J., Minzoni, R. T., Cruz, V. J. (2018). 2500-year paleotempestological record of intense storms for the northern Gulf of Mexico, United States. *Marine Geology*, 396: 26-42.
- Buynevich, I. V., FitzGerald, D. M., and van Heteren, S. (2004). Sedimentary records of intense storms in Holocene barrier sequences, Maine, USA. *Marine Geology*, 2010: 135-148.
- Castagno, K. A., Ruehr, S. A., Donnelly, J. P., and Woodruff, J. D. (2017). Grain-size analysis and sediment dynamics of hurricane-induced event beds in a coastal New England pond [abstract #EP12B-08]. American Geophysical Union Conference, New Orleans, LA, Fall 2017.
- Donnelly, J. P., Bryant, S. S., Butler, J., Dowling, J., Fan, L., Hausmann, N., Newby, P., Shuman, B., Stern, J., Westover, K., and Webb III, T. (2001). 700 yr sedimentary record of intence hurricane landfalls in southern New England. GSA Bulletin, 113(6).
- Ford, K. H. (2003). Assessment of the Rhode Island Coastal Lagoon Ecosystem (Unpublished doctoral dissertation). University of Rhode Island, Kingston, RI.
- Kelley, J. T., Gehrels, W. R., and Belknap, D. F. (1995). Late Holocene Relative Sea-Level Rise and the Geoloical Development of Tidal Marshes at Wells, Maine, U.S.A. *Journal of Coastal Research*, 11: 136-153.
- Kosciuch, T. J., Pilarczyk, J. E., Hong, I., Fritz, H. M., Horton, B. P., Rarai, A., Harrison, M. J. and Jockley, F. R. (2018). Foraminifera reveal a shallow nearshore origin for overwash sediments deposited by Tropical Cyclone Pam in Vanuatu (South Pacific). *Marine Geology*, 396: 171-185.
- Randall, PE. Hampton: a Century of Town and Beach, 1888-1988. [photos] Chapter 5, pg 266, 271, 272. http://www.hampton.lib.nh.us/hampton/history/randall/photos/photos5.htm
- Wells, J. T. (1995). Effects of Sea Level Rise on Coastal Sedimentation and Erosion. In Eisma, D (ed.), Climate Change: Impact on Coastal Habitation (pp. 111-136). Florida, USA: Lewis Publishers.