Gulf of Maine Expedition 2002 A Snapshot in Time

Gulf of Maine Summit October 2004

Natalie Springuel Maine Sea Grant Extension College of the Atlantic Bar Harbor, Maine 04609 207-288-5015 nspringuel@ecology.coa.edu

Gulf of Maine Expedition 2002 Sponsored















- High

And many others...

Quebec

New Brunswick

Saint John

Yarmouth

Fundy Nat'l Park

Maine

St. Andre Eastpor

Gulf of Maine

Georges Bank

Penabscot **Bar Harbor**

> **Boothbay Harbor** Portland

Isle of Shoals

Mass

NH

Boston

Biddeford

Cape Cod Provincetown

Bay of Fundy Annapolis Royal

Huntington Point

Belliveau Cove

Cape Sable Island Clark's Harbour

Map by Heather

5

Nova Scotia




Gulf of Maine

In 2002, people were concerned about...

- Coastal Development
- Coastal Access
- Tourism
- Working Waterfronts:
 Fishing and Aquaculture

- Pollution and Debris
- Industrialization
- Shipping and Transportation
- Land Protection
- Biodiversity



Provincetown, Cape Cod

Coastal _ Development


Cape Cod

Gulf of Maine Expedition

2002



Coastal-development





4 mg

Coastal-development

13 a ne

L

Massachusetts coast




Coastal-development

Penobscot Bay, Maine


and a line want and see a strange and and






Gulf of Maine Expedition

2002



Southwest, Nova Scotia





Bay of Fundy







Meteghan, Nova Scoti





Massachusetts North Shore

.

3.03

10

St. Berry









000

Penobscot Bay, Maine



Chance Harbour, New Brunswick

































Working Waterfronts



Eastport, Maine











Halls' Harbour, Nova Scotia





Rockland, Maine





Saint John, New Brunswick



Casco Bay, Maine







South of Boston, Massachusetts



Boston Harbor, Massachusetts



-

Saint John, New Brunswick





outhwest, Nova Scotia and



Gulf of Maine Expedition

2002





17----



Fundy Isles, New Brunswick





社 社 上

Cape Canal and Plymouth regions, Massachusetts





Coleson Cove and Point Lepreau, New Brunswick



Cutler, Maine



Industrialization





Saint John, New Brunswick



Industrialization

Whites Cove, Nova Scotia

STOP the QUARRY







Transportation and Shippin



Penobscot Bay, Maine



Transportation and Shippin

and the description

Saint John, New Brunswick



Casco Bay, Maine



THE CAT

BAY ferries.

Yarmouth, Nova Scotia



Plum Island, Massachusetts



Land Protection

Eastern Penoboscot Bay, Maine

Land Protection

Boothbay Harbor area, Maine

Gulf of Maine Expedition

2002

This island is managed by the Petit Manan National Wildlife Refuge to protect nesting assbirds and their habitat. Terns, elders, putfins, guillemots, petrels, nesting assbirds and guils nest on some of Maine's coastal islands. During the summer representation of the summer of the summer nesting assess it is important not to disturb these birds. Please help protect island wildlife by complying with regulations. Your cooperation is appreciated.

Little Thrumcap Island

For more information, contact Refuge Manager, Petit Manan National Wildlife Refuge at (207) 566-2124.

OPEN FOR DAY USE ONLY Pets And Open Fires Are Prohibited





+# 34 4 4 4 4 1 4 1 7 1 7

New Hampshire/Maine border area



Cape Cod, Massachusetts



Boston, Massachusetts



Children's Island, Massachusetts







Casco Bay, Maine





-

Ê







St. Martin's region, New Brunswick












Sea Cucumber in Penobscot Bay, and Goosefish egg case in New Brunswick





Biodiversity

Sea star from Stonington region, Maine





Biodiversity

Irish moss, Fundy Isles, New Brunswick

